

Local Election Signage Policy - 2022

Authorised Council Owned Land

- a. The Horowhenua District Council will allow electoral signage on Council owned land at specified locations in Levin, Foxton, Foxton Beach and Shannon only. Such signs will be subject to the following limits:
 - Approved sites are shown on the attached maps.
 - No sign shall be located where it is considered to be a traffic hazard in the opinion of the Council (Council Officer, Electoral Officer or Council contractor).
 - Signs may be permitted to be displayed up to two (2) months prior to the Election Day but must be removed within two (2) working days after Election Day.
 - Signs shall be displayed, if practicable, at right angles to the road.
 - Signs shall comply with the following specifications:

	Conditions
Maximum number of words	11 words or symbols
Maximum number of characters	90
Minimum lettering height	120 mm
Maximum face area (may be double sided)	3.0 m ²
Maximum sign height	4.0 m

- b. All signs must include an authorisation in accordance with the Local Electoral Act 2001.
- c. Each candidate will be permitted to erect one (1) sign per location.
- d. Council reserves the right to require the immediate removal or relocation of any electoral sign if the signs placement is considered hazardous or inappropriate; or if the content is inappropriate or breaches any policy, bylaw or enactment.
- e. Candidates are entirely responsible to ensure signs are installed and fixed in such a manner that they are not blown down or torn from supporting structures. Where signage is exposed to damage whether from natural events or vandalism, candidates are responsible for the repair and/or removal as necessary.
- f. Council may on giving of three (3) days' notice to the candidates concerned, remove any damaged signage and charge costs of removal back to the candidates. Where it is considered that damaged/loose signage has public risk, Council may remove the signage and charge back the costs of such removal immediately.
- g. In addition the following provisions shall apply:
 - No signs will be permitted on Council roads or on unapproved Council owned land.
 - Where signs are found on Council property in unauthorised locations or in breach of any conditions officers shall:



- o advise the electoral officer; and,
- o maintain/update a register of such signs; and,
- \circ take immediate action to remove the signs; and,
- contact the candidate for that person to collect their sign(s).
- In any and all circumstances above, Council may charge back to the candidate the reasonable costs of notification/removal.
- Signs must be removed as soon as practicable after Election Day and certainly within two (2) business days. Signs not removed within this timeframe may be removed by, and disposed of, by Council without further liability. Where it is necessary to take this action costs will be charged back to the candidates concerned.
- Mobile signs on vehicles¹ (including trailers) will be permitted whilst the vehicle is in use on a road, and subject to those vehicles complying with all other vehicular requirements. Mobile signs on stationary vehicles (including trailers) are not permitted.
- The Council shall be entitled to recover reasonable costs (at the discretion of a compliance officer or electoral officer) in the application of the Policy.
- h. Candidates are advised to consult with Waka Kotahi with regard to erecting any signs adjacent or within the corridor of a State Highway.
- i. Sign locations:

Area	Location	Permitted Area	Notes
Foxton Electoral Sign Area	Seaview Gardens	Adjacent to the perimeter facing Union Street, outside the fence on road reserve, as depicted in Map 01 - 2022 Local Elections Signage.	No signs are to be attached to the fence or placed behind the fence. No signs are to obstruct the footpath or entrances to Seaview Gardens.
Shannon Electoral Sign Area	Shannon Domain	The western end of Shannon Domain in Vogel Street in a northerly direction to the boundary with the Mavis Vincent Pavilion (a distance of approximately 50 metres) as depicted on Map 02 - 2022 Local Elections Signage. <u>SIGNS ARE NOT PERMITTED</u> <u>WITHIN THE EXCLUSION</u> <u>ZONES SHOWN ON THE MAP</u>	No signs are permitted within 10 metres of the boundary with the intersection of Vogel and Ballance Streets or within 5 metres of the kerbline in Vogel Street.
Levin Electoral Sign Area	The Levin Village Green	Facing Salisbury Street, Queen Street as depicted on Map 03 - 2022 Local Election Signage. <u>SIGNS ARE NOT PERMITTED</u> <u>WITHIN THE EXCLUSION</u> <u>ZONES SHOWN ON THE MAP</u>	No signs are permitted within 10 metres of the boundary with the intersection of Salisbury Street and Queen Street West or within 3 metres of paved areas.

🔇 06 366 0999 🖲 06 366 0983 😋 Private Bag 4002, Levin 5540 🙆 126 Oxford St, Levin 5510

Nwww.horowhenua.govt.nz @enquiries@horowhenua.govt.nz

¹ Mobile signs on vehicles does not include vehicle sign writing.



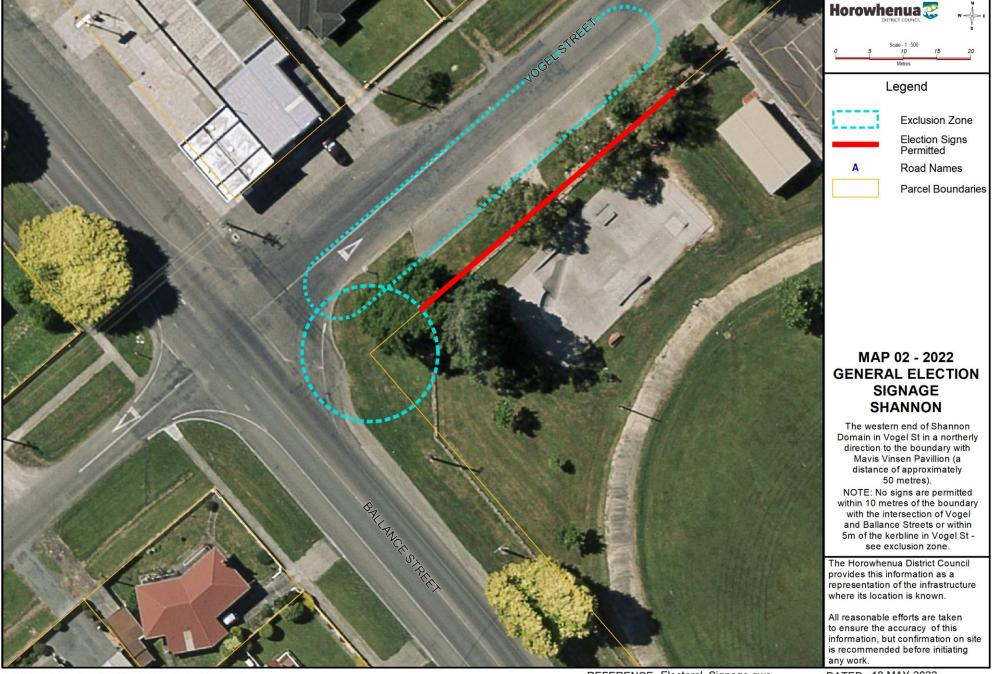
Levin Electoral Sign Area	The Levin Domain	Facing Salisbury Street and Bath Street, as depicted on Map 05 - 2022 Local Election Signage. <u>SIGNS ARE NOT PERMITTED</u> <u>WITHIN THE EXCLUSION</u> <u>ZONES SHOWN ON THE MAP</u>	No signs are permitted within 10 metres of the boundary with the intersection of Bath Street and Salisbury Street or within 3 metres of paved areas.
Levin Electoral Sign Area	Cambridge opposite MacArthur	Reserve facing Cambridge Street opposite MacArthur Street as depicted on Map 06 – 2022 Local Election Signage. <u>SIGNS ARE NOT PERMITTED</u> <u>WITHIN THE EXCLUSION</u> <u>ZONES SHOWN ON THE MAP</u>	No signs are permitted within 3 metres of the paved areas.
Levin Electoral Sign Area	Iona Reserve	Reserve facing Bartholomew Road and MacArthur Street as depicted on Map 07 – 2022 Local Election Signage. SIGNS ARE NOT PERMITTED WITHIN THE EXCLUSION ZONES SHOWN ON THE MAP	No signs are permitted within 10 metres of the boundary with the intersection of Bartholomew Road and MacArthur Street or within 3 metres of paved areas.
Foxton Beach Sign Area	Darwick Reserve	Facing Seabury Avenue as depicted on Map 03 – 2022 Local Election Signage. SIGNS ARE NOT PERMITTED WITHIN THE EXCLUSION ZONES SHOWN ON THE MAP	No signs are permitted within 10 metres of the boundary with the intersection of Seabury Avenue and Darwick Street or within 5 metres of kerblines.

This schedule must be read in conjunction with the maps attached to this Policy.

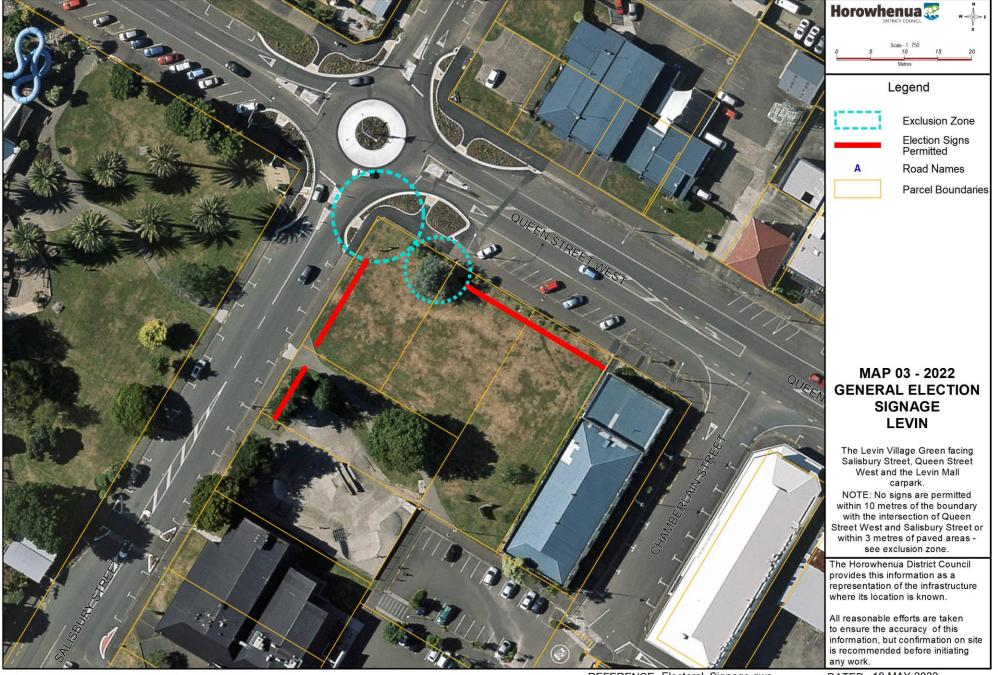
Dated – May 2022



Cadastral Base Derived from Digital Cadastral Database- Crown Copyright Reserved. Reproduced Under Licence from Land Information New Zealand.



Cadastral Base Derived from Digital Cadastral Database- Crown Copyright Reserved. Reproduced Under Licence from Land Information New Zealand. REFERENCE: Electoral_Signage.gws



Cadastral Base Derived from Digital Cadastral Database- Crown Copyright Reserved. Reproduced Under Licence from Land Information New Zealand. REFERENCE: Electoral_Signage.gws




Cadastral Base Derived from Digital Cadastral Database- Crown Copyright Reserved. Reproduced Under Licence from Land Information New Zealand.

Horowhenua 🕵 Legend **Exclusion Zone** Election Signs Permitted Parcel Boundaries ISBLI MAP 05 - 2022 **GENERAL ELECTION** SIGNAGE LEVIN The Levin Domain facing Bath Street and Salisbury Street NOTE: No signs are permitted within 10 metres of the boundary with the intersection of Bath Street and Salisbury Street or within 3 metres of paved areas see exclusion zone. The Horowhenua District Council provides this information as a representation of the infrastructure where its location is known. All reasonable efforts are taken to ensure the accuracy of this information, but confirmation on site is recommended before initiating any work.

Additional Levin Ward Maps 5,6,7 adopted for inclusion in the Local Election Signage Policy at Council Meeting 29 June 2022

Cadastral Base Derived from Digital Cadastral Database- Crown Copyright Reserved. Reproduced Under Licence from Land Information New Zealand.

REFERENCE: Electoral_Signage.gws



Cadastral Base Derived from Digital Cadastral Database- Crown Copyright Reserved. Reproduced Under Licence from Land Information New Zealand.

REFERENCE: Electoral_Signage.gws



Cadastral Base Derived from Digital Cadastral Database- Crown Copyright Reserved. Reproduced Under Licence from Land Information New Zealand. REFERENCE: Electoral_Signage.gws